Navigation Tips

November 2019

AUTOSPORT, DECEMBER 4, 1953



". . . poor overworked navigator-timekeeper. . ."



2019 GORDON BENNETT RALLY

Don't be shy about asking for help

Equipment

- Pens & Pencils (2B or softer)
- Highlighters
- Time of Day Timepiece
- Stopwatch / Stopclock Simple Start/Stop Function

Larger Digits preferable

- Velcro
- Map(s) in case you get lost!

Before you even sign on, it is a good idea to synchronise your time-of-day timepiece with that of the organiser.

Route Book

Transport Sections

	Inter Dist	Total Dist		Landmark or other sign	Standard Time	Regularity Time
1	0.00	0.00		Start at Exit of Hotel Car Park and drive to Hotel Exit	09:30 AM	
2	0.20	0.20		Exit Mount Wolseley		
3	0.50	0.70		Riverbank Restaurant		
4	0.20	0.90	•	Morrissey & Co. Solicitors on Right		
5	0.10	1.00		Junction and Bridge. SP Enniscorthy/Bunclody		
6	0.10	1.10		Roundabout and Fuel on Left in 300 m		
7	0.30	1.40	┝	Junction SP Rathoe L1024		
8	0.40	1.80		O'Shea ROOFING on Right		
9	2.20	4.00		Rathoe Village Entrance sign		

	Inter Dist	Total Dist		Landmark or other sign	Standard Time	Regularity Time
1	0.00	0.00		Start at Exit of Hotel Car Park and drive to Hotel Exit	09:30 AM	
2	0.20	0.20		Exit Mount Wolseley		
3	0.50	0.70		Riverbank Restaurant		
4	0.20	0.90		Morrissey & Co. Solicitors on Right		
5	0.10	1.00		Junction and Bridge. SP Enniscorthy/Bunclody		
6	0.10	1.10	_	Roundabout and Fuel on Left in 300 m		
7	0.30	1.40	┝	Junction SP Rathoe L1024		
8	0.40	1.80		O'Shea ROOFING on Right		
9	2.20	4.00		Rathoe Village Entrance sign		

	Inter Dist	Total Dist		Landmark or other sign	Standard Time	Regularity Time
1	0.00	0.00		Start at Exit of Hotel Car Park and drive to Hotel Exit	09:55 09:30 AM	
2	0.20	0.20		Exit Mount Wolseley		
3	0.50	0.70		Riverbank Restaurant		
4	0.20	0.90		Morrissey & Co. Solicitors on Right		
5	0.10	1.00		Junction and Bridge. SP Enniscorthy/Bunclody		
6	0.10	1.10		Roundabout and Fuel on Left in 300 m		
7	0.30	1.40	┝	Junction SP Rathoe L1024		
8	0.40	1.80		O'Shea ROOFING on Right		
9	2.20	4.00		Rathoe Village Entrance sign		

	Inter Dist	Total Dist		Landmark or other sign	Standard Time	Regularity Time
1	0.00	0.00		Start at Exit of Hotel Car Park and drive to Hotel Exit	<i>09:55:30</i> 09:30 AM	
2	0.20	0.20		Exit Mount Wolseley		
3	0.50	0.70		Riverbank Restaurant		
4	0.20	0.90	•	Morrissey & Co. Solicitors on Right		
5	0.10	1.00		Junction and Bridge. SP Enniscorthy/Bunclody		
6	0.10	1.10		Roundabout and Fuel on Left in 300 m		
7	0.30	1.40	┝	Junction SP Rathoe L1024		
8	0.40	1.80		O'Shea ROOFING on Right		
9	2.20	4.00		Rathoe Village Entrance sign		

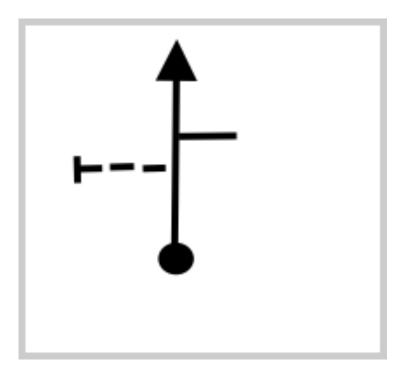
	Inter Dist	Total Dist		Landmark or other sign	Standard Time	Regularity Time
1	0.00	0.00		Start at Exit of Hotel Car Park and drive to Hotel Exit	<i>09:55</i> 09:30 AM	
2	0.20	0.20		Exit Mount Wolseley		
3	0.50	0.70	≜	Riverbank Restaurant		
4	0.20	0.90		Morrissey & Co. Solicitors on Right		
5	0.10	1.00		Junction and Bridge. SP Enniscorthy/Bunclody		
6	0.10	1.10		Roundabout and Fuel on Left in 300 m		
7	0.30	1.40	┝	Junction SP Rathoe L1024		
8	0.40	1.80		O'Shea ROOFING on Right		
9	2.20	4.00		Rathoe Village Entrance sign		

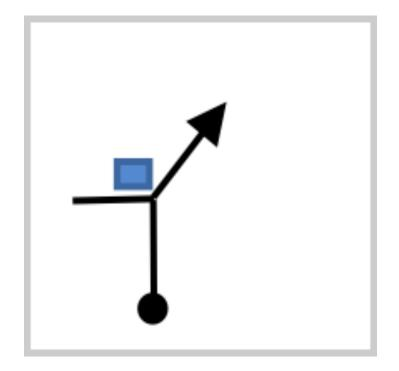
	Inter Dist	Total Dist		Landmark or other sign	Standard Time	Regularity Time
1	0.00	0.00	•	Start at Exit of Hotel Car Park and drive to Hotel Exit	<i>09:55</i> 09:30 AM	
2	0.20	0.20	•	Exit Mount Wolseley		
3	0.50	0.70		Riverbank Restaurant	Interpr of diag	retation grams
4	0.20	0.90		Morrissey & Co. Solicitors on Right		
5	0.10	1.00		Junction and Bridge. SP Enniscorthy/Bunclody		
6	0.10	1.10	- v	Roundabout and Fuel on Left in 300 m		
7	0.30	1.40	┝	Junction SP Rathoe L1024		
8	0.40	1.80		O'Shea ROOFING on Right		
9	2.20	4.00		Rathoe Village Entrance sign		

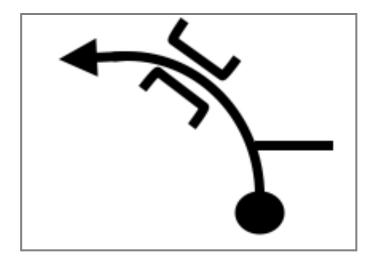
	Inter Dist	Total Dist		Landmark or other sign	Standard Time	Regularity Time
1	0.00	0.00		Start at Exit of Hotel Car Park and drive to Hotel Exit	<i>09:55</i> 09:30 AM	
2	0.20	0.20		Exit Mount Wolseley		
3	0.50	0.70		Riverbank Restaurant	Interp of diag	retation grams
4	0.20	0.90		Morrissey & Co. Solicitors on Right		
5	0.10	1.00		Junction and Bridge. SP Enniscorthy/Bunclody		
6	0.10	1.10		Roundabout and Fuel on Left in 300 m		
7	0.30	1.40	┝	Junction SP Rathoe L1024		
8	0.40	1.80		O'Shea ROOFING on Right		
9	2.20	4.00		Rathoe Village Entrance sign		

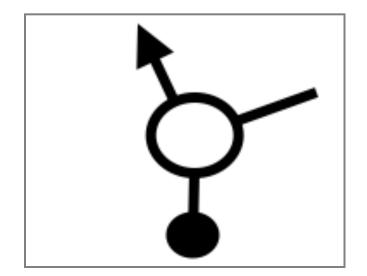
Frank is not always too generous with the size of his diagrams, T but it is usually pretty obvious what is meant.

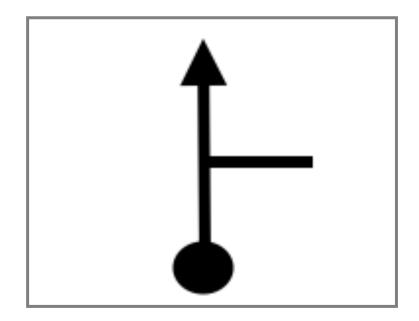
	Inter Dist	Total Dist		Landmark or other sign	Standard Time	Regularity Time
1	0.00	0.00		Start at Exit of Hotel Car Park and drive to Hotel Exit	<i>09:55</i> 09:30 AM	
2	0.20	0.20		Exit Mount Wolseley		
3	0.50	0.70		Riverbank Restaurant	Interpretation of diagrams	
4	0.20	0.90		Morrissey & Co. Solicitors on Right		
5	0.10	1.00		Junction and Bridge. SP Enniscorthy/Bunclody		
6	0.10	1.10		Roundabout and Fuel on Left in 300 m		STOP
7	0.30	1.40	↓	Junction SP Rathoe L1024	-	\bullet
8	0.40	1.80		O'Shea ROOFING on Right		
9	2.20	4.00		Rathoe Village Entrance sign		











	Inter Dist	Total Dist		Landmark or other sign	Standard Time	Regularity Time
1	0.00	0.00		Start at Exit of Hotel Car Park and drive to Hotel Exit	<i>09:55</i> 09:30 AM	
2	0.20	0.20		Exit Mount Wolseley		
3	0.50	0.70		Riverbank Restaurant	Highlight "missable" instructions	
4	0.20	0.90	att	Morrissey & Co. Solicitors on Right		
5	0.10	1.00		Junction and Bridge. SP Enniscorthy/Bunclody		
6	0.10	1.10		Roundabout and Fuel on Left in 300 m		
7	0.30	1.40	↓	Junction SP Rathoe L1024		
8	0.40	1.80		O'Shea ROOFING on Right		
9	2.20	4.00		Rathoe Village Entrance sign		

Regularity Sections

Jogularity

LE JOG

Lands End to John O'Groats

	Inter Dist	Total Dist		Landmark or other sign	Standard Time	Regularity Time
10	0.90	4.90	•	Junction SP Kellistown Church		
11	0.10	5.00	/	Start Regularity at Light Blue Hall Door on Left		
12	0.00	0.00		Kellistown Zero Trip and start watch at scheduled due time	09:50:00	00:00
13	0.18	0.18		Lane on Right just before house entrance Stay on main road		00:27
14	0.23	0.41		Small Telecommunications building on Left with Brown door		01:01
15	0.22	0.63		House entrance on Right with short White Wall		01:35
16	0.07	0.70		Road on Left with "1798" memorial stone		01:45

	Inter Dist	Total Dist		Landmark or other sign	Standard Time	Regularity Time
10	0.90	4.90	•	Junction SP Kellistown Church		
11	0.10	5.00		Start Regularity at Light Blue Hall Door on Left		
12	0.00	0.00		Kellistown Zero Trip and start watch at scheduled due time	<i>10:20:00</i> 09:50:00	00:00
13	0.18	0.18		Lane on Right just before house entrance Stay on main road		00:27
14	0.23	0.41		Small Telecommunications building on Left with Brown door		01:01
15	0.22	0.63		House entrance on Right with short White Wall		01:35
16	0.07	0.70		Road on Left with "1798" memorial stone		01:45

Whatever timing issues you may have, always remember that staying on the designated route is paramount. Many of us have done the correct speed on the wrong road.

Do the same thing with the Cumulative Distances for these sections as you do for the Transport Sections.

Cross them out.

	Inter Dist	Total Dist		Landmark or other sign	Standard Time	Regularity Time			
10	0.90	4.90	•	Junction SP Kellistown Church					
11	0.10	5.00	/	Start Regularity at Light Blue Hall Door on Left					
12	0.00	0.00		Kellistown Zero Trip and start watch at scheduled due time	<i>10:20:00</i> 09:50:00	00:00			
1	YOU MUST START YOUR								
1									
1	at the time designated for your departure								
1						01:45			

	Inter Dist	Total Dist		Landmark or other sign	Standard Time	Regularity Time
10	0.90	4.90	↓	Junction SP Kellistown Church		
11	0.10	5.00	/	Start Regularity at Light Blue Hall Door on Left		
12	0.00	0.00		Kellistown Zero Trip and start watch at scheduled due time	<i>10:20:00</i> 09:50:00	00:00

YOU MUST START YOUR STOPWATCH at the time designated for your departure even if you're not in the right place!

On each regularity there were two time checks – one near the beginning and one near the end.

Each was located at one of the instructions in the Route Book.

At the time check, there was a wire laid across the road which activated your transponder on which the time was recorded. There was also a pair of marshals who had a watch to record a "back-up" time.

It is important that your Car No. is easily observable so that it may also be noted by the marshals.

If you have been able to leave the designated regularity start at the specified time and remembered to start your stopwatch, you should have little difficulty in getting to the first check on time. You may spot this check as you pass.

The next few slides are for those who are particularly enthusiastic about keeping "ON TIME".

If you don't fall into this category just do your best to arrive at the junctions/landmarks at the times specified in the Route Book. If you have spotted the location of the first time check, you should note the time on your stopwatch.

You can now compare this with the time suggested in the Route Book.

If there is a discrepancy you should adjust the "Due Times" for the rest of the regularity.

If you were 2 seconds late add 2 If you were 3 seconds early subtract 3

20	0.22	1.64	-	Road on Left opposite Stone cottage on Right.	04:08 04:06
21	0.23	1.87		Black gates set back on Right	04:42 04:40
22	0.23	2 secol 2.10	nds late	Sign on Gate on Right. "Eirgrid Stay Out"	05:17 05:15
23	0.26	2.36		"Road Narrows" sign on Left	05:56 05:54
24	0.33	2.69		"Riverview" on Right	06:45 06:43
25	0.17	2.86		Dilapidated house with new windows on Right	07:11 07:09
26	0.20	3.06		Ashfield House on Right	07:41 07:39
27	0.26	3.32		Double 6 bar gate set back on Left	08:20 08:18

If, for whatever reason you haven't been able to leave the specified start at anything like the specified time, start your stopwatch as you leave the start and keep to the "Due Times".

You will incur a "maximum" at the start but your finish penalty will reflect how you did DURING the regularity. If you have erred catastrophically, just follow the route and defer to those crews who have not.

You may also be able to consult another competitor – assuming they are correct! – to restore equilibrium To be competitive on the regularities it is a good idea for the driver to be able to see the stopwatch/stopclock

After each landmark/junction, the driver should be told the distance to the next one and also the time at which he/she should be passing it.

The driver will need to be reminded constantly of the nature of the landmark/ junction, as well as the time

If the stopwatch is out of the driver's sight, regular updates of actual time and ideal time will need to be provided.

Communication can take different forms

Give driver the due time and let him/her adjust speed by reference to the watch Just tell him/her how many seconds early or late Count the driver down in seconds to each tulip/landmark

Tulip Pitfalls

Short Intervals

Over Page

14	0.23	0.41		Small Telecommunications building on Left with Brown door	01:01
15	0.22	0.63		House entrance on Right with short White Wall	01:35
16	0.07	0.70	-	Road on Left with "1798" memorial stone	01:45
17	0.36	1.06		Black gates on Left	02:39
18	0.26	1.32	⊧	Junction	03:18
19	0.10	1.42		White house set back on Right with Grey trim	03:33
20	0.22	1.64	-1	Road on Left opposite Stone cottage on Right.	04:06
21	0.23	1.87		Black gates set back on Right	04:40
22	0.23	2.10		Sign on Gate on Right. "Eirgrid Stay Out"	05:15
23	0.26	2.36		"Road Narrows" sign on Left	05:54
24	0.33	2.69		"Riverview" on Right	06:43
25	0.17	2.86		Dilapidated house with new windows on Right	07:09
26	0.20	3.06		Ashfield House on Right	07:39
27	0.26	3.32		Double 6 bar gate set back on Left	08:18

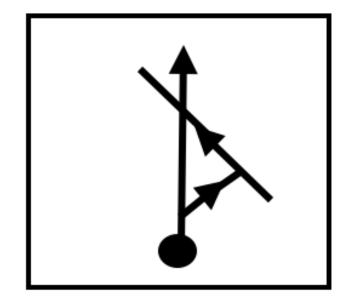
28	0.03	3.35	←	Junction at house with High Hedged Wall on Left	08:22
29	0.30	3.65	► t	Junction and Church on Right	09:07
30	0.15	3.80		Kilmeany House gate on Right	09:30
31	0.29	4.09		Illuminated pillars on Left	10:13
32	0.22	4.31	+	Minor Crossroads	10:46
33	0.06	4.37		Tee-junction with road diagonally opposite on Right. STOP. SP Tinryland	11:01
34	0.15	4.52		Red hall door on Left with stained glass.	11:23
35	0.22	4.74	-	Junction on Left	11:56
36	0.28	5.02		Junction. CAUTION. STOP. SP Milford	12:47
37	0.25	5.27		Galvanised Gate on Left with "Notice"	13:24
38	0.23	5.50		Caution Sign for "Concealed Entrance" on Left	13:59

					03:33
20	0.22	1.64	-	Road on Left opposite Stone cottage on Right.	04:06
21	0.23	1.87		Black gates set back on Right	04:40
22	0.23	2.10		Sign on Gate on Right. "Eirgrid Stay Out"	05:15
23	0.26	2.36		"Road Narrows" sign on Left	05:54
24	0.33	2.69		"Riverview" on Right	06:43
25	0.17	2.86		Dilapidated house with new windows on Right	07:09
26	0.20	3.06		Ashfield House on Right	07:39
27	0.26	3.32		Double 6 bar gate set back on Left Turn over QUICKLY	08:18



4.50	0.4	
4.72	0.22	
4.75	0.03	
4.80	0.05	

4.50	0.4	
4.72	0.22	
4.75	0.03	•
4.80	0.05	



Happy Motoring

